

LOS ALAMOS COUNTY TRAILHEAD ASSESSMENT
Inventory Review Atlas

April 2022

PAGE INTENTIONALLY LEFT BLANK

## **Table of Contents**

Tab	ole of Contents	3
i.	Key Terminology	5
ii.	Trailhead Assessment – Overall Approach	5
1.	Canyon Rim Trailhead	7
2.	Canyon Rim Trail Access Point	9
3.	East Park Trailhead	11
4.	Graduation Canyon Trail Access Point	13
5.	Pueblo Canyon Rim Trail Access	15
6.	Kinnikinnik Park Trailhead	17
7.	Bell Trail Trailhead	19
8.	Quemazon Trailhead	21
9.	Perimeter Trail Access Point	23
10.	Upper Pueblo Trail Access Point	25
11.	Upper Pueblo Canyon Trail Access Point	27
12.	North Pueblo Trail Access Point	29
13.	Perimeter Trail Access Point	31
14.	Mitchell Trailhead	33
15.	Nina Marsh Tennis Court Trail Access Point	35
16.	Upper Walnut Trail Access Point	37
17.	Upper Walnut Trail Access Point (2)	39
18.	Woodland Trailhead	41
19.	Woodland Trail Access Point	43
20.	Perimeter Trail Access Point	45
21.	Rendija Canyon Trail Access Point	47
22.	Name:	49
23.	Bayo Canyon Trailhead	49
24.	Pajarito Trailhead	51
25.	Barranca Crossing Trail Access Point	53
26.	Gonzales Road Trail Access Point	55
27.	Deer Trap Trailhead	57
28.	Bayo Canyon Trail Access Point	59
29.	. Kwage Mesa Trailhead	61
30.	North Pueblo Bench Trail Access Point	63
31.	Homestead Crossing Trail Access Point	65

32.	School Canyon Trail Access Point	67
33.	Homestead Crossing Trail Access Point	69
34.	Olive Street Trailhead	71
35.	South Pueblo Bench Trail Access Point	73
36.	Camp May Trailhead	75
37.	South Perimeter Trailhead	77
38.	Cañon del Valle Trail Access Point	79
39.	Perimeter Trail Access Point	81
40.	Ponderosa Trailhead	83
41.	Burnt Mesa Trailhead	85
42.	Old Road Trails Access Point	87
43.	Knife Edge Trail Access Point	89
44.	Powerline Point Trail Access Point	91
45.	Ridgeline-Potrillo Mesa Trail Access Point	93
46.	Water Canyon Overlook Trail Access Point	95
47.	Potrillo Canyon Loop Access Point	97
48.	White Rock Canyon Rim Trail Access Point	99
49.	Red Dot Trailhead	101
50.	Pinon Park Trail Access Point	103
51.	Cañada del Buey Trailhead #1	105
52.	State Road 4 Trail Access Point	107
53.	Mountain Meadows-Chamisa Trail Access Point	109
54.	Cañada del Buey Trail Access Point #2	111
55.	Blue Dot Trailhead	113

#### i. Key Terminology

Component	Definition
Directional Signage	Signage that directs trail users to the trail and provides general information on the trail direction, length, and connections to other trails.
Informational Kiosk	A kiosk that includes the trail name, general trail usage rules, operational announcements, and a trail overview map
Trail ID Signage	A sign that includes the trailhead name for a trailhead and the trail name for trail access points to the trailhead/trail access. The sign should be larger so that the trail access or trailhead can easily be distinguished and located.
Trail Access Point	A point of connection to a trail or trail system. A trail access point at minimum should include Directional Signage and a Trail ID Sign. Other amenities could include dog waste stations, trash respectable, seating, and a informational kiosk.
Trail, Multi-Use	An accessible trail that is separated from the road and provides recreational opportunities or connection to walkers, bikers, rollerbladers, and equestrian users. Paths that make a circuit within a single site are "Loop Walks."
Trail, Primitive	A trail, unpaved, located within a park or natural area that provides recreational opportunities or connections to users. Minimal surface improvements that may or may not meet accessibility standards.
Trailhead	A designated staging area at a trail access point. The trailhead should include a Trail ID sign, Directional Signage, Informational Kiosk, parking, trash receptacles, and dog waste stations. Trailheads may also include restrooms drinking water, shade, and seating.

### ii. <u>Trailhead Assessment – Overall Approach</u>

Each trailhead or trail access point was scored in the following four (4) categories:

- 1. Evaluation of Comfort and Convenience Features
- 2. Evaluation of Trailhead Design and Ambiance
- 3. Neighborhood Score
- 4. Community Score

### (1) Evaluation of Comfort and Convenience Features

This inventory evaluates features that provide comfort and convenience to the users. These are components that a user might not go to the trailhead specifically to use but are things which enhance the users' experience by making it a nicer place to be. The presence of features such as shade, seating, and restrooms have the effect of increasing the value of the trailhead or trail access point. Assessment includes documentation and evaluation of the following 11 components:

- 1. Trail ID Signage
- 2. Parking
- 3. Directional Signage
- 4. Shade
- 5. Informational Kiosk
- 6. Trash Receptacles
- 7. Restrooms

- 8. Lights
- 9. Seating
- 10. Water Fountain
- 11. Dog Pick-Up Station

Comfort and Convenience Features are scored using the following rating system:

**0** = Not Functioning or Not Present; **1** = Below Expectations; **2** = Meets Expectations; **3** = Exceeds Expectations.

**Overall Comfort and Convenience Score Rubric:** 0 to 11 = 1.1; 12 - 24 = 1.2; 25 - 36 = 1.3

#### (2) Evaluation of Trailhead Design and Ambiance

Using the same scoring system that is used for components, the quality of overall *Design and Ambiance* was evaluated. The quality of the users' experience is enhanced by a pleasant setting and good design and diminished by a lack thereof. Good design not only makes a place look nice, but it also makes it feel safe and pleasant, and encourages people to visit more often and to stay longer.

**Design and Ambiance** are scored using the following rating system:

1 = Below Expectations; 2 = Meets Expectations; 3 = Exceeds Expectations

#### (3) Neighborhood Score

Each trailhead or trail access point was evaluated from the perspective of a resident *that lives nearby*. High scoring trailheads are easily accessible to pedestrians in the neighborhood and are unobtrusive to the surrounding neighborhood. Trailheads that do not have a high neighborhood score may not be located within walking distance of residents or may draw large crowds for which parking is not provided.

**Neighborhood Score** uses the following rating system:

1 = Below Expectations; 2 = Meets Expectations; 3 = Exceeds Expectations

#### (4) Community Score

Trailheads or trail access points were evaluated from the perspective of residents in the greater community. High scoring trailheads in this category may be unique within the recreation system, have a broad draw from throughout the community, have the capacity and associated facilities to serve larger crowds, or are in areas that are accessible only by car. For example, low scoring trailheads may have limited parking or controlled access for the broader community.

**Community Score** uses the following rating system:

1 = Below Expectations; 2 = Meets Expectations; 3 = Exceeds Expectations

#### (5) Determining an Overall Score for Each Site

In order to compare trailheads and trail access points to one another and develop a prioritized list for improvements, an overall trail score was assigned. This was developed using the following formula.

Total Score = (Overall Comfort & Convenience Score) x (Design & Ambiance Score) x (Average of Neighborhood & Community Scores)

## 1. Canyon Rim Trailhead

#### East Road

**Evaluation of Comfort and Convenience Features** 

Component	Count	Condition, Comfort & Convenience Score (0-3)
Trailhead Signage	1	2
Parking	1	2
Directional Signage	0	0
Shade	0	0
Informational Kiosk	1	1
Trash Receptacles	1	2
Restrooms	1	2
Lights	1	2
Seating	1	2
Water Fountain	0	0
Dog Pick-Up Station	1	2
TOTAL	8	15

### **Evaluation of Trailhead Design and Ambiance**

	Overall Ambiance & Design Score (1-3)	
Trailhead/Trail Access Point	2	

## **Neighborhood & Community Score**

Criteria	Neighborhood Score (1-3)	Community Score (1-3)
<b>Location &amp; Trail Access</b>	2	2
Trail Connections	3	3
AVERAGE	2.5	

### **Comments:**

- Bathrooms are not ADA accessible
- Ample parking area and convenient connection to trail that crosses E Rd (below-grade) to Co-op grocery store on north side
- Kiosk signage is weathered and hard to read

## Recommended Classification (Trailhead or Trail Access Point):

Trailhead





Spacious parking lot includes ADA spot



Trailhead amenities; trail adopted by Co-op



Below-grade connection across East Rd (502)



Signage is weathered and text-heavy

## 2. Canyon Rim Trail Access Point

#### East Road near Fire Station

#### **Evaluation of Comfort and Convenience Features**

Component	Count	Condition, Comfort & Convenience (0-3)
Trailhead Signage	0	0
Parking	1	2
Directional Signage	0	0
Shade	1	2
Informational Kiosk	1	1
Trash Receptacles	1	2
Restrooms	0	0
Lights	0	0
Seating	1	2
Water Fountain	0	0
Dog Pick-Up Station	1	2
TOTAL	6	11

### **Evaluation of Trailhead Design and Ambiance**

	Overall Ambiance &	
	Design (1-3)	
Trailhead/Trail Access Point	2	

### **Neighborhood & Community Score**

Criteria	Neighborhood Score (1-3)	Community Score (1-3)
Location & Trail Access	2	2
Trail Connections	2	2
AVERAGE	2	

### **Comments:**


- ADA access ramp from nearby parking area
- Dense tree canopy creates a comfortable and scenic access point and seating area
- Unclear whether nearby parking at Fire Station is an intended shared use lot for trail access

## Recommended Classification (Trailhead or Trail Access Point):

**Trail Access Point** 









Access point with trail connection beyond



Scenic forest views and dense canopy



Unclear parking permission at Fire Station

## 3. East Park Trailhead

#### At East Park

#### **Evaluation of Comfort and Convenience Features**

Component	Count	Condition, Comfort & Convenience (0-3)
Trailhead Signage	1	2
Parking	1	2
Directional Signage	1	2
Shade	1	2
Informational Kiosk	1	1
Trash Receptacles	1	2
Restrooms	1	2
Lights	1	2
Seating	1	2
Water Fountain	0	0
Dog Pick-Up Station	1	2
TOTAL	10	19

# **Evaluation of Trailhead Design and Ambiance**

3	Overall Ambiance & Design (1-3)
Trailhead/Trail Access Point	2

## **Neighborhood & Community Score**

Criteria	Neighborhood Score	Community Score
	(1-3)	(1-3)
Location & Trail Access	2	3
Trail Connections	2	2
AVERAGE	2.3	

## **Comments:**

- Shared parking with Animal Shelter
- Shared amenities with East Park shade structure, mini golf, playground

## Recommended Classification (Trailhead or Trail Access Point):

Trailhead





Trail access (beyond bollards)



Shared shade structure with park



Weathered, text heavy signage



Shared parking with Animal Shelter

## 4. Graduation Canyon Trail Access

At Pine St Playlot

#### **Evaluation of Comfort and Convenience Features**

Component	Count	Condition, Comfort & Convenience (0-3)
Trailhead Signage	0	0
Parking	1	2
Directional Signage	0	0
Shade	0	0
Informational Kiosk	0	0
Trash Receptacles	0	0
Restrooms	0	0
Lights	0	0
Seating	0	0
Water Fountain	0	0
Dog Pick-Up Station	0	0
TOTAL	1	2

## **Evaluation of Trailhead Design and Ambiance**

	Overall Ambiance & Design (1-3)
Trailhead/Trail Access Point	1

### **Neighborhood & Community Score**

Criteria	Neighborhood Score (1-3)	Community Score (1-3)
Location & Trail Access	3	1
Trail Connections	3	1
AVERAGE	2	

### **Comments:**

- Limited signage and distinguishing trailhead features make this access point difficult to locate
- Unstriped cul-de-sac makes it unclear where parking is available for trail access
- Lack of standard trail/directional signage
- Primitive, rugged trail; yet very scenic

## Recommended Classification (Trailhead or Trail Access Point):

**Trail Access Point** 





Parking & trail access (next to orange fencing)



Trail access is unclear



Trail access sign



Rugged yet very scenic trail

## 5. Pueblo Canyon Rim Trail Access

### Canyon Rd

**Evaluation of Comfort and Convenience Features** 

Component	Count	Condition, Comfort & Convenience (0-3)
Trailhead Signage	0	0
Parking	1	1
Directional Signage	1	2
Shade	0	0
Informational Kiosk	0	0
Trash Receptacles	0	0
Restrooms	0	0
Lights	0	0
Seating	0	0
Water Fountain	0	0
Dog Pick-Up Station	0	0
TOTAL	2	3

### **Evaluation of Trailhead Design and Ambiance**

	Overall Ambiance & Design (1-3)	
Trailhead/Trail Access Point	1	

### **Neighborhood & Community Score**


Criteria	Neighborhood Score (1-3)	Community Score (1-3)
Location & Trail Access	2	2
Trail Connections	2	2
AVERAGE	2	

#### **Comments:**

- This access point does not show up as a GIS point
- Lack of standard trail/directional signage
- Undeveloped parking area

## Recommended Classification (Trailhead or Trail Access Point):

Trail access Point



## 6. Kinnikinnik Park Trailhead

At Los Alamos County Aquatic Center

**Evaluation of Comfort and Convenience Features** 

Component	Count	Condition, Comfort & Convenience (0-3)
Trailhead Signage	1	2
Parking	1	2
Directional Signage	1	2
Shade	1	2
Informational Kiosk	1	1
Trash Receptacles	1	1
Restrooms	1*	2
Lights	1	2
Seating	1	2
Water Fountain	0	0
Dog Pick-Up Station	0	0
TOTAL	9	16

<sup>\*</sup> Restrooms associated with Aquatic Center

**Evaluation of Trailhead Design and Ambiance** 

3	Overall Ambiance & Design (1-3)	
Trailhead/Trail Access Point	2	

## **Neighborhood & Community Score**

Criteria	Neighborhood Score (1-3)	Community Score (1-3)
Location & Trail Access	2	3
Trail Connections	2	2
AVERAGE	2.3	

### **Comments:**

- Ample parking at Aquatic Center
- Rugged yet scenic loop trail
- Lack of directional signage at trailhead

# Recommended Classification (Trailhead or Trail Access Point):

Trailhead



## 7. Bell Trail Trailhead

## On Omega Road

#### **Evaluation of Comfort and Convenience Features**

Component	Count	Condition, Comfort & Convenience (0-3)
Trailhead Signage	0	0
Parking	0	0
Directional Signage	0	0
Shade	0	0
Informational Kiosk	0	0
Trash Receptacles	0	0
Restrooms	0	0
Lights	0	0
Seating	0	0
Water Fountain	0	0
Dog Pick-Up Station	0	0
TOTAL	0	0

## **Evaluation of Trailhead Design and Ambiance**

	Overall Ambiance &
	Design (1-3)
Trailhead/Trail Access Point	1

## **Neighborhood & Community Score**


Criteria	Neighborhood Score (1-3)	Community Score (1-3)
<b>Location &amp; Trail Access</b>	1	2
Trail Connections	1	2
AVERAGE	1.5	

#### **Comments:**

- Could not locate the trail access
- Lack of standard trail/directional signage
- Undeveloped parking area
- No trailhead amenities
- There is ample space to develop a trailhead staging area

## Recommended Classification (Trailhead or Trail Access Point):

Trailhead



### 8. Quemazon Trailhead

At Quemazon Trail Rd, near Trinity Dr

**Evaluation of Comfort and Convenience Features** 

Component	Count	Condition, Comfort & Convenience (0-3)
Trailhead Signage	1	2
Parking	1	2
Directional Signage	0	0
Shade	1	2
Informational Kiosk	1	2
Trash Receptacles	0	0
Restrooms	0	0
Lights	0	0
Seating	0	0
Water Fountain	0	0
Dog Pick-Up Station	0	0
TOTAL	4	8

### **Evaluation of Trailhead Design and Ambiance**

3	
	Overall Ambiance & Design (1-3)
Trailhead/Trail Access Point	2

# Neighborhood & Community Score

Criteria	Neighborhood Score	Community Score (1-3)
	(1-3)	(1-5)
Location & Trail Access	2	2
Trail Connections	2	2
AVERAGE	2	-

#### **Comments:**

- Rugged trail with mulched parking lot
- Lack of signage and distinguishing amenities make trail access difficult to locate
- With access to a number of trails west of town, this should be a high priority for amenity improvements that make it a trailhead rather than just a trail access point

## Recommended Classification (Trailhead or Trail Access Point):

Trailhead





Sign from Quemazon Trail Road



Parking area



Kiosk and trail access



Kiosk with updated trail map

## 9. Perimeter Trail Access Point

At 4<sup>7th</sup> St

#### **Evaluation of Comfort and Convenience Features**

Component	Count	Condition, Comfort & Convenience (0-3)
Trailhead Signage	0	0
Parking	0	0
Directional Signage	1	1
Shade	0	0
Informational Kiosk	0	0
Trash Receptacles	0	0
Restrooms	0	0
Lights	0	0
Seating	0	0
Water Fountain	0	0
Dog Pick-Up Station	0	0
TOTAL	1	1

### **Evaluation of Trailhead Design and Ambiance**

0	
	Overall Ambiance &
	Design (1-3)
Trailhead/Trail Access Point	1

## **Neighborhood & Community Score**

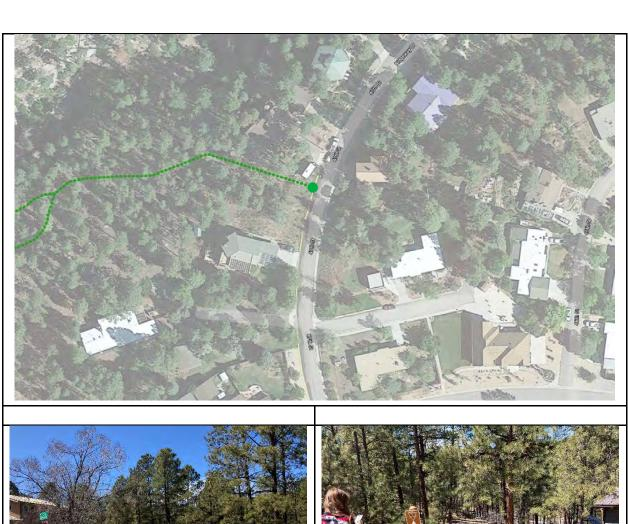
Criteria	Neighborhood Score	Community Score
	(1-3)	(1-3)
Location & Trail Access	2	1
Trail Connections	2	2
AVERAGE	1.75	

### **Comments:**

- Stairs to trail access point
- Very minimal trail access point with on-street parking available
- Convenient for nearby neighbors to access trail system to the west

# Recommended Classification (Trailhead or Trail Access Point):

**Trail Access Point** 





Trail access view from 47<sup>th</sup> St



Trail sign and view of trail



## 10. Upper Pueblo Trail Access Point

On north side of North Rd

#### **Evaluation of Comfort and Convenience Features**

Component	Count	Condition, Comfort & Convenience (0-3)
Trailhead Signage	0	0
Parking	1	2
Directional Signage	1	1
Shade	0	0
Informational Kiosk	0	0
Trash Receptacles	0	0
Restrooms	0	0
Lights	0	0
Seating	0	0
Water Fountain	0	0
Dog Pick-Up Station	0	0
TOTAL	2	3

### **Evaluation of Trailhead Design and Ambiance**

	Overall Ambiance & Design (1-3)
	Design (1-5)
Trailhead/Trail Access Point	1

## **Neighborhood & Community Score**

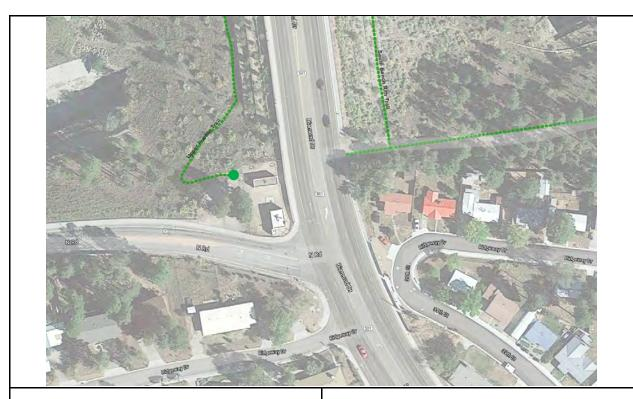
Criteria	Neighborhood Score (1-3)	Community Score (1-3)
Location & Trail Access	1	1
Trail Connections	1	2
AVERAGE	1.25	

### **Comments:**

- Scenic trail into canyon area
- Parking access located at intersection of N Rd & Diamond Dr making the access to the trail difficult
- Parking is limited

## Recommended Classification (Trailhead or Trail Access Point):

**Trail Access Point** 





No on- or off-street parking available



Paved drive leads to trail access



Scenic overlook at trail access; directional sign



View of trail looking west from access point

## 11. Upper Pueblo Canyon Trail Access Point

On west side of North Rd

**Evaluation of Comfort and Convenience Features** 

Component	Count	Condition, Comfort & Convenience (0-3)
Trailhead Signage	0	0
Parking	1	1
Directional Signage	1	2
Shade	0	0
Informational Kiosk	0	0
Trash Receptacles	0	0
Restrooms	0	0
Lights	0	0
Seating	0	0
Water Fountain	0	0
Dog Pick-Up Station	0	0
TOTAL	2	3

## **Evaluation of Trailhead Design and Ambiance**

9	
	Overall Ambiance & Design (1-3)
Trailhead/Trail Access Point	1

## **Neighborhood & Community Score**


Criteria	Neighborhood Score	<b>Community Score</b>
	(1-3)	(1-3)
Location & Trail Access	1	1
Trail Connections	1	1
AVERAGE	1	_

### **Comments:**

- Scenic access point to upper canyon trails
- Undeveloped, small parking area
- Access to parking is difficult making access limited
- Lack of standard trail signage

## Recommended Classification (Trailhead or Trail Access Point):

**Trail Access Point** 



## 12. North Pueblo Trail Access Point

At 48<sup>th</sup> St

#### **Evaluation of Comfort and Convenience Features**

Component	Count	Condition, Comfort & Convenience (0-3)
Trailhead Signage	0	0
Parking	0	0
Directional Signage	1	2
Shade	0	0
Informational Kiosk	0	0
Trash Receptacles	0	0
Restrooms	0	0
Lights	0	0
Seating	0	0
Water Fountain	0	0
Dog Pick-Up Station	0	0
TOTAL	1	2

## **Evaluation of Trailhead Design and Ambiance**

	Overall Ambiance &
	Design (1-3)
Trailhead/Trail Access Point	2

## **Neighborhood & Community Score**


Criteria	Neighborhood Score (1-3)	Community Score (1-3)
Location & Trail Access	2	1
Trail Connections	2	1
AVERAGE	1.5	

### **Comments:**

- Scenic access point to upper trails
- Limited signage and distinguishing trailhead features make this access point difficult to locate
- Lack of standard trail signage
- On-street parking

## Recommended Classification (Trailhead or Trail Access Point):

**Trail Access Point** 



Trail sign and view beyond

## 13. Perimeter Trail Access Point

From Yucca St Total Score: 1.7

#### **Evaluation of Comfort and Convenience Features**

Component	Count	Condition, Comfort & Convenience (0-3)
Trailhead Signage	0	0
Parking	0	0
Directional Signage	1	1
Shade	0	0
Informational Kiosk	0	0
Trash Receptacles	0	0
Restrooms	0	0
Lights	0	0
Seating	0	0
Water Fountain	0	0
Dog Pick-Up Station	0	0
TOTAL	1	1

## **Evaluation of Trailhead Design and Ambiance**

9	
	Overall Ambiance & Design (1-3)
Trailhead/Trail Access Point	1

## **Neighborhood & Community Score**

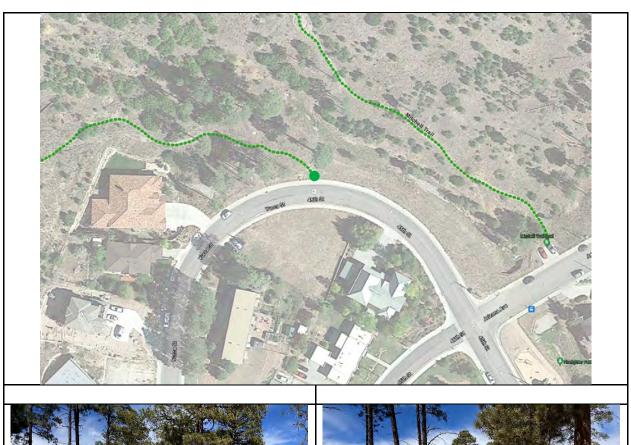
Criteria	Neighborhood Score (1-3)	Community Score (1-3)
Location & Trail Access	2	1
Trail Connections	2	1
AVERAGE	1.5	1

### **Comments:**

- Limited signage and distinguishing trailhead features make this access point difficult to locate
- On-street parking
- Lack of standard trail signage

# Recommended Classification (Trailhead or Trail Access Point):

**Trail Access Point** 





From on-street parking on Yucca/45<sup>th</sup> St



Directional signage

## 14. Mitchell Trailhead

#### On Arizona Ave

#### **Evaluation of Comfort and Convenience Features**

Component	Count	Condition, Comfort & Convenience (0-3)
Trailhead Signage	1	2
Parking	1	2
Directional Signage	1	2
Shade	1	2
Informational Kiosk	1	2
Trash Receptacles	0	0
Restrooms	0	0
Lights	0	0
Seating	1	1
Water Fountain	0	0
Dog Pick-Up Station	0	0
TOTAL	6	11

### **Evaluation of Trailhead Design and Ambiance**

3	
	Overall Ambiance & Design (1-3)
Trailhead/Trail Access Point	2

## **Neighborhood & Community Score**

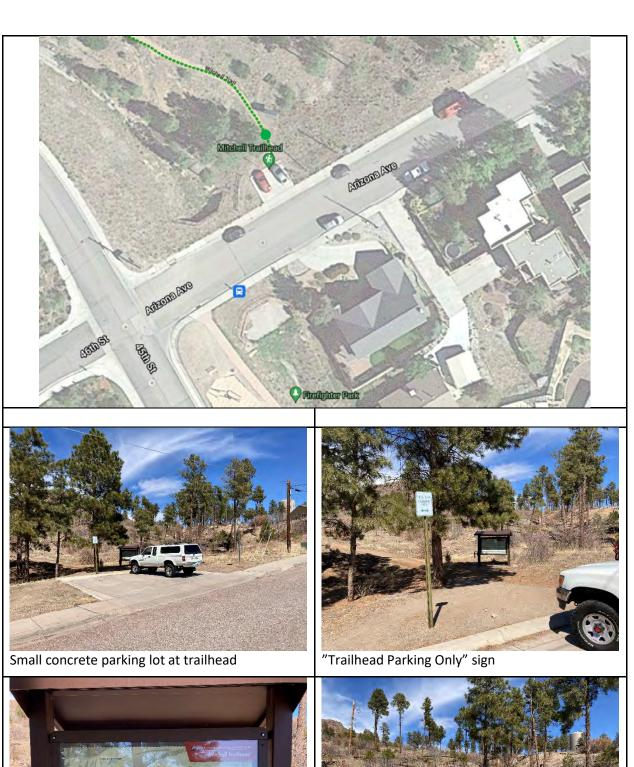
Criteria	Neighborhood Score (1-3)	Community Score (1-3)
Location & Trail Access	2	2
Trail Connections	2	2
AVERAGE	2	

### **Comments:**

- Small but convenient trailhead for the northwest area of town
- Good shade coverage provided by established pines
- Two off-street parking spaces
- More seating could add comfort and provide a more useable trailhead

## Recommended Classification (Trailhead or Trail Access Point):

Trailhead









# 15. Nina Marsh Tennis Court Trail Access Point

Access to Upper Walnut Trail

#### **Evaluation of Comfort and Convenience Features**

Component	Count	Condition, Comfort & Convenience (0-3)
Trailhead Signage	0	0
Parking	1	1
Directional Signage	1	1
Shade	0	0
Informational Kiosk	0	0
Trash Receptacles	1	2
Restrooms	0	0
Lights	0	0
Seating	1	1
Water Fountain	0	0
Dog Pick-Up Station	0	0
TOTAL	4	5

## **Evaluation of Trailhead Design and Ambiance**

3	
	Overall Ambiance & Design (1-3)
Trailhead/Trail Access Point	1

#### **Neighborhood & Community Score**

Criteria	Neighborhood Score (1-3)	Community Score (1-3)
Location & Trail Access	1	1
Trail Connections	2	1
AVERAGE	1.25	

### **Comments:**

- Minimal-amenity trail access point with shared parking at Nina Marsh tennis court
- Trail connects north and south ends of neighborhood with public tennis court; trailhead amenities could add functionality and presence to this small park
- Lack of standard trail signage
- Has space to accommodate a trailhead

### Recommended Classification (Trailhead or Trail Access Point):

**Trail Access Point** 





Unstriped parking at base of access road



Access road looking up from tennis court



Seating at tennis court



Limited trail signage at access point

## 16. Upper Walnut Trail Access Point

At 35<sup>th</sup> St

### **Evaluation of Comfort and Convenience Features**

Component	Count	Condition, Comfort & Convenience (0-3)
Trailhead Signage	0	0
Parking	0	0
Directional Signage	0	0
Shade	0	0
Informational Kiosk	0	0
Trash Receptacles	0	0
Restrooms	0	0
Lights	0	0
Seating	0	0
Water Fountain	0	0
Dog Pick-Up Station	0	0
TOTAL	0	0

## **Evaluation of Trailhead Design and Ambiance**

9	
	Overall Ambiance & Design (1-3)
Trailhead/Trail Access Point	1

### **Neighborhood & Community Score**

Criteria	Neighborhood Score (1-3)	Community Score (1-3)
Location & Trail Access	1	1
Trail Connections	1	1
AVERAGE	1	

## **Comments:**

- Narrow access trail between private property
- Lack of signage and distinguishing amenities makes trail access difficult to locate
- Lack of standard trail/directional signage

# Recommended Classification (Trailhead or Trail Access Point):

**Trail Access Point** 



## 17. Upper Walnut Trail Access Point (2)

At upper 35<sup>th</sup> St

## **Evaluation of Comfort and Convenience Features**

Component	Count	Condition, Comfort & Convenience (0-3)
Trailhead Signage	0	0
Parking	0	0
Directional Signage	1	2
Shade	0	0
Informational Kiosk	0	0
Trash Receptacles	0	0
Restrooms	0	0
Lights	0	0
Seating	0	0
Water Fountain	0	0
Dog Pick-Up Station	0	0
TOTAL	1	2

## **Evaluation of Trailhead Design and Ambiance**

	Overall Ambiance &
	Design (1-3)
Trailhead/Trail Access Point	1

## **Neighborhood & Community Score**


Criteria	Neighborhood Score (1-3)	Community Score (1-3)
Location & Trail Access	1	1
Trail Connections	2	1
AVERAGE	1.25	

### **Comments:**

- Narrow access trail between private property
- Lack of standard trail signage

## Recommended Classification (Trailhead or Trail Access Point):

**Trail Access Point** 



### 18. Woodland Trailhead

#### At Arizona Ave

#### **Evaluation of Comfort and Convenience Features**

Component	Count	Condition, Comfort & Convenience (0-3)
Trailhead Signage	1	2
Parking	0	0
Directional Signage	1	1
Shade	0	0
Informational Kiosk	0	0
Trash Receptacles	0	0
Restrooms	0	0
Lights	0	0
Seating	0	0
Water Fountain	0	0
Dog Pick-Up Station	0	0
TOTAL	2	3

### **Evaluation of Trailhead Design and Ambiance**

9	
	Overall Ambiance & Design (1-3)
Trailhead/Trail Access Point	1

#### **Neighborhood & Community Score**

Criteria	Neighborhood Score (1-3)	Community Score (1-3)
Location & Trail Access	2	1
Trail Connections	2	1
AVERAGE	1.5	

### **Comments:**

- Scenic overlook along with connections to trails north and south of Arizona Ave make this a high-priority candidate for trailhead improvements including off-street parking
- Lack of standard trail/directional signage

# Recommended Classification (Trailhead or Trail Access Point):

Trailhead





On-street parking along Arizona Ave



Signage and scenic trail overlook beyond



Boulders mark opening to Woodland Trail



Trail access across the street (Arizona Ave)

## 19. Woodland Trail Access Point

At Fire Station on Range Rd

#### **Evaluation of Comfort and Convenience Features**

Component	Count	Condition, Comfort & Convenience (0-3)
Trailhead Signage	0	0
Parking	0	0
Directional Signage	1	2
Shade	0	0
Informational Kiosk	0	0
Trash Receptacles	0	0
Restrooms	0	0
Lights	0	0
Seating	0	0
Water Fountain	0	0
Dog Pick-Up Station	0	0
TOTAL	1	2

## **Evaluation of Trailhead Design and Ambiance**

9	
	Overall Ambiance & Design (1-3)
Trailhead/Trail Access Point	1

## **Neighborhood & Community Score**


Criteria	Neighborhood Score (1-3)	Community Score (1-3)
Location & Trail Access	1	1
Trail Connections	2	1
AVERAGE	1.25	

### **Comments:**

- Two minimal-amenity trail access points with potential shared parking at Fire Station
- North of parking lot access is to Woodland Trail; east across Range Rd access is to Dot Grant Trail and Dot Grant Sidewalk
- Lack of standard trail signage

## Recommended Classification (Trailhead or Trail Access Point):

Trail Access Point



## 20. Perimeter Trail Access Point

## Along Maple Dr

#### **Evaluation of Comfort and Convenience Features**

Component	Count	Condition, Comfort & Convenience (0-3)
Trailhead Signage	0	0
Parking	0	0
Directional Signage	1	2
Shade	0	0
Informational Kiosk	0	0
Trash Receptacles	0	0
Restrooms	0	0
Lights	0	0
Seating	0	0
Water Fountain	0	0
Dog Pick-Up Station	0	0
TOTAL	1	2

### **Evaluation of Trailhead Design and Ambiance**

0	
	Overall Ambiance &
	Design (1-3)
Trailhead/Trail Access Point	1

## **Neighborhood & Community Score**

Criteria	Neighborhood Score	<b>Community Score</b>
	(1-3)	(1-3)
Location & Trail Access	2	1
Trail Connections	2	1
AVERAGE	1.5	

### **Comments:**

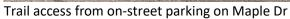
- Minimal-amenity trail access point
- On-street parking along Maple Dr is difficult due to road geometry
- Lack of standard trail signage

# Recommended Classification (Trailhead or Trail Access Point):

**Trail Access Point** 









Trail signage and rugged, scenic Perimeter Trail

## 21. Rendija Canyon Trail Access Point

### Along Range Rd

#### **Evaluation of Comfort and Convenience Features**

Component	Count	Condition, Comfort & Convenience (0-3)
Trailhead Signage	0	0
Parking	1	2
Directional Signage	1	2
Shade	0	0
Informational Kiosk	0	0
Trash Receptacles	0	0
Restrooms	0	0
Lights	0	0
Seating	0	0
Water Fountain	0	0
Dog Pick-Up Station	0	0
TOTAL	2	4

## **Evaluation of Trailhead Design and Ambiance**

	Overall Ambiance &
	Design (1-3)
Trailhead/Trail Access Point	1

#### **Neighborhood & Community Score**


Criteria	Neighborhood Score	Community Score
	(1-3)	(1-3)
Location & Trail Access	1	1
Trail Connections	2	2
AVERAGE	1.5	

### **Comments:**

- As a primary access point to the Rendija Canyon Trail and with an existing undeveloped parking area, this access point could be a high priority candidate for trailhead amenity improvements
- Currently this trailhead lacks most amenities and proper/standard signage

## Recommended Classification (Trailhead or Trail Access Point):

Trailhead



#### 22. Name:

### 23. Bayo Canyon Trailhead

### Along N Mesa Rd

#### **Evaluation of Comfort and Convenience Features**

Component	Count	Condition, Comfort & Convenience (0-3)
Trailhead Signage	1	2
Parking	1	2
Directional Signage	1	2
Shade	1	2
Informational Kiosk	1	2
Trash Receptacles	0	0
Restrooms	0	0
Lights	0	0
Seating	0	0
Water Fountain	0	0
Dog Pick-Up Station	0	0
TOTAL	5	10

### **Evaluation of Trailhead Design and Ambiance**

9	
	Overall Ambiance & Design (1-3)
Trailhead/Trail Access Point	1

### **Neighborhood & Community Score**

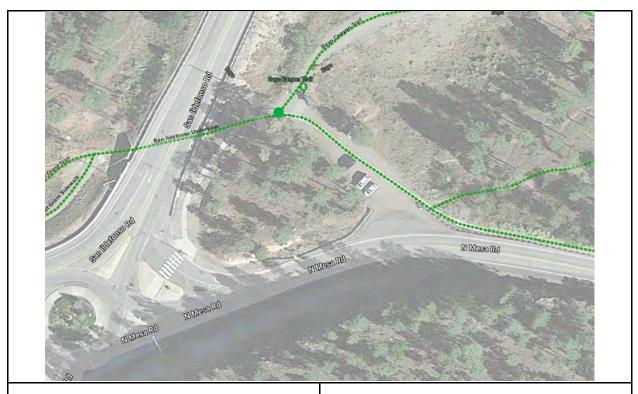
Criteria	Neighborhood Score (1-3)	Community Score (1-3)
Location & Trail Access	2	2
Trail Connections	3	3
AVERAGE	2.5	

#### **Comments:**

- Signage to trailhead is present heading west on N Mesa Rd but additional signage along Diamond Dr could help orient motorists
- Connection to San Ildefonso underpass serves as major connection to trails west of San Ildefonso Rd, making this a higher priority candidate for trailhead improvements like parking, seating, restrooms

### Recommended Classification (Trailhead or Trail Access Point):

Trailhead





Sign along N Mesa Rd (heading west)



Gravel parking area



Kiosk with updated trail map



Connection to San Ildefonso ped underpass

## 24. Pajarito Trailhead

## On Rendija Rd

#### **Evaluation of Comfort and Convenience Features**

Component	Count	Condition, Comfort & Convenience (0-3)
Trailhead Signage	1	1
Parking	1	2
Directional Signage	1	2
Shade	1	2
Informational Kiosk	1	1
Trash Receptacles	0	0
Restrooms	0	0
Lights	0	0
Seating	0	0
Water Fountain	0	0
Dog Pick-Up Station	0	0
TOTAL	5	8

## **Evaluation of Trailhead Design and Ambiance**

9	
	Overall Ambiance & Design (1-3)
Trailhead/Trail Access Point	2

## **Neighborhood & Community Score**

Criteria	Neighborhood Score (1-3)	Community Score (1-3)
Location & Trail Access	2	2
Trail Connections	3	3
AVERAGE	2.5	

### **Comments:**

- Large parking lot capable of handling group events
- Dense forest canopy surrounding trailhead creates a unique trailhead with a secluded forest feel
- Lack of standard signage and confusing access to trail

## Recommended Classification (Trailhead or Trail Access Point):

Trailhead





Ample parking lot at trailhead



Kiosk sign at trail entrance - tells canyon history



Directional signage near trail entrance



Directional signage close up – Forest Map

## 25. Barranca Crossing Trail Access Point

## Along Barranca Rd

### **Evaluation of Comfort and Convenience Features**

Component	Count	Condition, Comfort & Convenience (0-3)
Trailhead Signage	0	0
Parking	0	0
Directional Signage	1	2
Shade	0	0
Informational Kiosk	0	0
Trash Receptacles	0	0
Restrooms	0	0
Lights	0	0
Seating	0	0
Water Fountain	0	0
Dog Pick-Up Station	0	0
TOTAL	1	2

### **Evaluation of Trailhead Design and Ambiance**

8	
	Overall Ambiance & Design (1-3)
Trailhead/Trail Access Point	1

## **Neighborhood & Community Score**

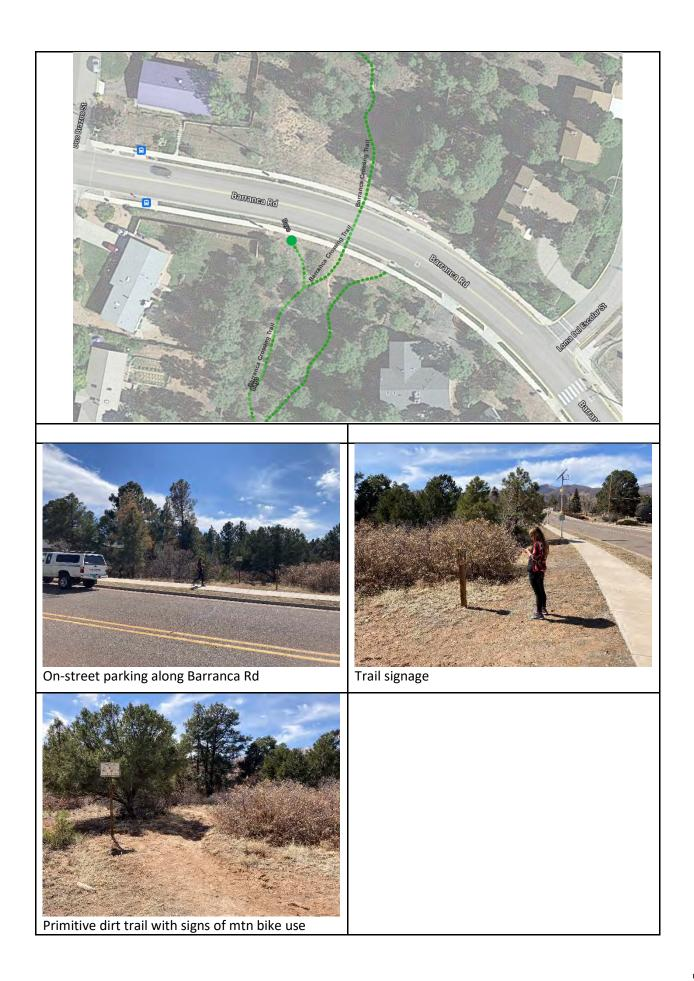
Criteria	Neighborhood Score (1-3)	Community Score (1-3)
Location & Trail Access	2	2
Trail Connections	2	2
AVERAGE	2	

### **Comments:**

- Minimal-amenity trail access point
- Lack of signage and distinguishing amenities make trail access difficult to locate

## Recommended Classification (Trailhead or Trail Access Point):

**Trail Access Point** 



## 26. Gonzales Road Trail Access Point

### Along Barranca Rd

#### **Evaluation of Comfort and Convenience Features**

Component	Count	Condition, Comfort & Convenience (0-3)
Trailhead Signage	0	0
Parking	0	0
Directional Signage	1	2
Shade	0	0
Informational Kiosk	0	0
Trash Receptacles	0	0
Restrooms	0	0
Lights	0	0
Seating	0	0
Water Fountain	0	0
Dog Pick-Up Station	0	0
TOTAL	1	2

### **Evaluation of Trailhead Design and Ambiance**

8	
	Overall Ambiance & Design (1-3)
Trailhead/Trail Access Point	1

## **Neighborhood & Community Score**

Criteria	Neighborhood Score (1-3)	Community Score (1-3)
Location & Trail Access	1	1
Trail Connections	2	2
AVERAGE	1.5	_

### **Comments:**

- Minimal-amenity trail access point
- Lack of signage and distinguishing amenities make trail access difficult to locate
- On-street parking is difficult along Barranca Rd due to road geometry

# Recommended Classification (Trailhead or Trail Access Point):

**Trail Access Point** 



### 27. Deer Trap Trailhead

#### At east end of Barranca Rd

#### **Evaluation of Comfort and Convenience Features**

Component	Count	Condition, Comfort & Convenience (0-3)
Trailhead Signage	0	0
Parking	1	2
Directional Signage	1	2
Shade	1	2
Informational Kiosk	0	0
Trash Receptacles	0	0
Restrooms	0	0
Lights	0	0
Seating	0	0
Water Fountain	0	0
Dog Pick-Up Station	0	0
TOTAL	3	6

### **Evaluation of Trailhead Design and Ambiance**

3	
	Overall Ambiance & Design (1-3)
Trailhead/Trail Access Point	1

### **Neighborhood & Community Score**


Criteria	Neighborhood Score (1-3)	Community Score (1-3)
Location & Trail Access	1	1
Trail Connections	3	3
AVERAGE	2	

### **Comments:**

- Undefined parking area along Barranca Rd
- Lack of standard signage
- Primary connection to trails northeast of town, scenic views throughout, and existing parking area make trailhead a high-priority candidate for trailhead amenity improvements including parking and seating

## Recommended Classification (Trailhead or Trail Access Point):

Trailhead



## 28. Bayo Canyon Trail Access Point

#### At North Mesa Stables

#### **Evaluation of Comfort and Convenience Features**

Component	Count	Condition, Comfort & Convenience (0-3)
Trailhead Signage	1	2
Parking	0	0
Directional Signage	1	2
Shade	0	0
Informational Kiosk	0	0
Trash Receptacles	0	0
Restrooms	0	0
Lights	0	0
Seating	0	0
Water Fountain	0	0
Dog Pick-Up Station	0	0
TOTAL	2	4

## **Evaluation of Trailhead Design and Ambiance**

	Overall Ambiance &
	Design (1-3)
Trailhead/Trail Access Point	1

## **Neighborhood & Community Score**

Criteria	Neighborhood Score (1-3)	Community Score (1-3)
Location & Trail Access	1	1
Trail Connections	2	2
AVERAGE	1.5	

### **Comments:**

- Minimal-amenity trail access point
- Potential parking area near trail access, but could be prohibited by other uses
- Lack of signage and distinguishing amenities make trail access difficult to locate

## Recommended Classification (Trailhead or Trail Access Point):

**Trail Access Point** 



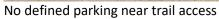


Trailhead sign on N Mesa Rd



Trail access between stables and manure pile







Adorable goats at stable adjacent trail access

## 29. Kwage Mesa Trailhead

#### At North Mesa Park

#### **Evaluation of Comfort and Convenience Features**

Component	Count	Condition, Comfort & Convenience (0-3)
Trailhead Signage	0	0
Parking	1	2
Directional Signage	1	2
Shade	0	0
Informational Kiosk	1	1
Trash Receptacles	0	0
Restrooms	0	1
Lights	0	0
Seating	0	0
Water Fountain	0	0
Dog Pick-Up Station	0	0
TOTAL	3	6

## **Evaluation of Trailhead Design and Ambiance**

9	
	Overall Ambiance & Design (1-3)
Trailhead/Trail Access Point	1

#### **Neighborhood & Community Score**

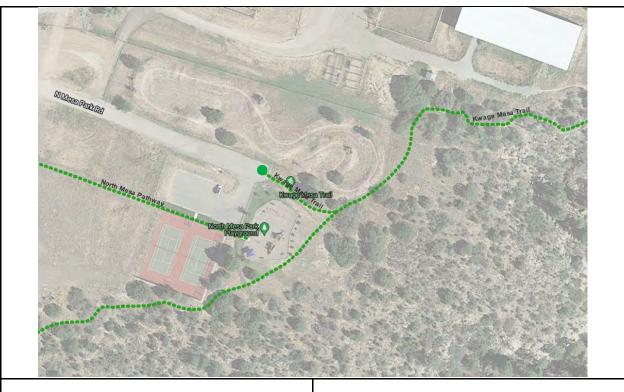
Criteria	Neighborhood Score (1-3)	Community Score (1-3)
Location & Trail Access	2	2
Trail Connections	2	2
AVERAGE	2	

### **Comments:**

- Shared amenities with park and playground including parking make this a group-friendly trailhead
- Need for directional signage for both trails and restroom location (at Brewer Arena)
- As one of few trailheads for trails east of town, may be higher-priority candidate for trailhead improvements (including shade and seating)

## Recommended Classification (Trailhead or Trail Access Point):

Trailhead





N Mesa Park Rd and parking area



Empty kiosk and directional sign at trailhead



Restroom and interpretive sign at trail start



Restrooms further down trail at Brewer Arena

## 30. North Pueblo Bench Trail Access Point

### At Walnut Street Playlot

#### **Evaluation of Comfort and Convenience Features**

Component	Count	Condition, Comfort & Convenience (0-3)
Trailhead Signage	0	0
Parking	0	0
Directional Signage	1	2
Shade	0	0
Informational Kiosk	0	0
Trash Receptacles	0	0
Restrooms	0	0
Lights	0	0
Seating	0	0
Water Fountain	0	0
Dog Pick-Up Station	0	0
TOTAL	1	2

## **Evaluation of Trailhead Design and Ambiance**

9	
	Overall Ambiance & Design (1-3)
Trailhead/Trail Access Point	1

### **Neighborhood & Community Score**

Criteria	Neighborhood Score (1-3)	Community Score (1-3)
Location & Trail Access	1	1
Trail Connections	1	1
AVERAGE	1	

### **Comments:**

- Shared amenities with park and playground including parking increase potential user groups for this trail access point
- Directional signage is not located at trail access from park, but further into the trail. This makes it very difficult to determine trail location and access

### Recommended Classification (Trailhead or Trail Access Point):

**Trail Access Point** 



## 31. Homestead Crossing Trail Access Point

At 33<sup>rd</sup> St

### **Evaluation of Comfort and Convenience Features**

Component	Count	Condition, Comfort & Convenience (0-3)
Trailhead Signage	1	2
Parking	0	0
Directional Signage	0	0
Shade	0	0
Informational Kiosk	0	0
Trash Receptacles	0	0
Restrooms	0	0
Lights	0	0
Seating	0	0
Water Fountain	0	0
Dog Pick-Up Station	0	0
TOTAL	1	2

## **Evaluation of Trailhead Design and Ambiance**

	Overall Ambiance &
	Design (1-3)
Trailhead/Trail Access Point	1

## **Neighborhood & Community Score**


Criteria	Neighborhood Score	<b>Community Score</b>
	(1-3)	(1-3)
Location & Trail Access	2	1
Trail Connections	2	1
AVERAGE	1.5	

### **Comments:**

- Minimal-amenity trail access point
- On-street parking on 33<sup>rd</sup> St is tight due to road geometry
- Lack of standard directional signage

# Recommended Classification (Trailhead or Trail Access Point):

**Trail Access Point** 



## 32. School Canyon Trail Access Point

# At 37<sup>th</sup> Street Playlot

### **Evaluation of Comfort and Convenience Features**

Component	Count	Condition, Comfort & Convenience (0-3)
Trailhead Signage	1	2
Parking	0	0
Directional Signage	0	0
Shade	1	2
Informational Kiosk	0	0
Trash Receptacles	1	2
Restrooms	0	0
Lights	0	0
Seating	0	0
Water Fountain	0	0
Dog Pick-Up Station	1	2
TOTAL	4	8

### **Evaluation of Trailhead Design and Ambiance**

8	
	Overall Ambiance & Design (1-3)
Trailhead/Trail Access Point	2

## **Neighborhood & Community Score**

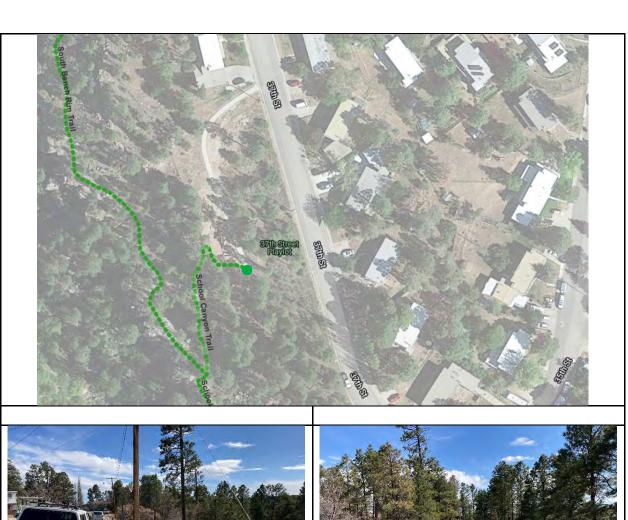
Criteria	Neighborhood Score (1-3)	Community Score (1-3)
Location & Trail Access	2	1
Trail Connections	2	1
AVERAGE	1.5	

### **Comments:**

- Convenient trail access for 37<sup>th</sup> St Playlot users and community from nearby neighborhood
- Lack of standard trail/directional signage

## Recommended Classification (Trailhead or Trail Access Point):

**Trail Access Point** 





On-street parking on 37<sup>th</sup> St



Concrete sidewalk from 37<sup>th</sup> St to Playlot



Trail access (primitive trail) from Playlot

## 33. Homestead Crossing Trail Access Point

At Ridgeway Playlot

#### **Evaluation of Comfort and Convenience Features**

Component	Count	Condition, Comfort & Convenience (0-3)
Trailhead Signage	1	2
Parking	1	2
Directional Signage	1	2
Shade	0	0
Informational Kiosk	0	0
Trash Receptacles	0	0
Restrooms	0	0
Lights	0	0
Seating	0	0
Water Fountain	0	0
Dog Pick-Up Station	0	0
TOTAL	3	6

## **Evaluation of Trailhead Design and Ambiance**

0	
	Overall Ambiance &
	Design (1-3)
Trailhead/Trail Access Point	1

#### **Neighborhood & Community Score**

Criteria	Neighborhood Score (1-3)	Community Score (1-3)
Location & Trail Access	2	2
Trail Connections	2	2
AVERAGE	2	

### **Comments:**

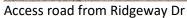
- Shared amenities with park and playground including parking make this a group-friendly trailhead
- Lack of standard trail/directional signage
- As one of few trailheads for trails east of town, may be higher-priority candidate for trailhead improvements (including shade and seating)

## Recommended Classification (Trailhead or Trail Access Point):

Trailhead









Parking area at playlot



Directional signage past playlot, not easy to find

## 34. Olive Street Trailhead

At Orange St & Olive St

**Evaluation of Comfort and Convenience Features** 

Component	Count	Condition, Comfort & Convenience (0-3)
Trailhead Signage	1	1
Parking	1	2
Directional Signage	0	0
Shade	0	0
Informational Kiosk	0	0
Trash Receptacles	0	0
Restrooms	0	0
Lights	0	0
Seating	0	0
Water Fountain	0	0
Dog Pick-Up Station	0	0
TOTAL	2	3

### **Evaluation of Trailhead Design and Ambiance**

	Overall Ambiance & Design (1-3)
Trailhead/Trail Access Point	1

## **Neighborhood & Community Score**

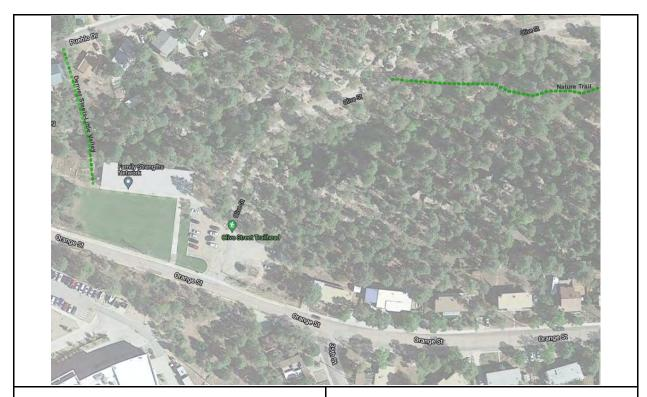
Criteria	Neighborhood Score (1-3)	Community Score (1-3)
Location & Trail Access	1	1
Trail Connections	1	1
AVERAGE	1	_

#### **Comments:**

- Trailhead signage present on Orange St, but lack of standard trail/directional signage
- Could not locate the trail access
- No trailhead amenities
- There is ample space to develop a trailhead staging area

# Recommended Classification (Trailhead or Trail Access Point):

Trailhead





Trailhead signage on Orange St



Trailhead not found, gates locked on Olive St

# 35. South Pueblo Bench Trail Access Point

# At Orange Street Playlot

**Evaluation of Comfort and Convenience Features** 

Component	Count	Condition, Comfort & Convenience (0-3)
Trailhead Signage	0	0
Parking	0	0
Directional Signage	0	0
Shade	0	0
Informational Kiosk	0	0
Trash Receptacles	0	0
Restrooms	0	0
Lights	0	0
Seating	0	0
Water Fountain	0	0
Dog Pick-Up Station	0	0
TOTAL	0	0

## **Evaluation of Trailhead Design and Ambiance**

0	
	Overall Ambiance &
	Design (1-3)
Trailhead/Trail Access Point	1

## **Neighborhood & Community Score**


Criteria	Neighborhood Score (1-3)	Community Score (1-3)
Location & Trail Access	1	1
Trail Connections	1	1
AVERAGE	1	

## **Comments:**

• Trailhead not found

# Recommended Classification (Trailhead or Trail Access Point):

N/A, see above



## 36. Camp May Trailhead

## At Camp May Campground

#### **Evaluation of Comfort and Convenience Features**

Component	Count	Condition, Comfort & Convenience (0-3)
Trailhead Signage	0	0
Parking	1	2
Directional Signage	1	2
Shade	1	2
Informational Kiosk	0	0
Trash Receptacles	1	2
Restrooms	1	3
Lights	0	0
Seating	1	2
Water Fountain	0	0
Dog Pick-Up Station	0	0
TOTAL	6	13

# **Evaluation of Trailhead Design and Ambiance**

9	
	Overall Ambiance & Design (1-3)
Trailhead/Trail Access Point	2

#### **Neighborhood & Community Score**

Criteria	Neighborhood Score (1-3)	Community Score (1-3)
Location & Trail Access	1	3
Trail Connections	2 3	
AVERAGE	2.25	

## **Comments:**

- Unable to access trailhead during site visit; road closed past ski area
- Observations from Google Earth and Street View. Shared amenities with Camp May group campground site, including: small parking area, restrooms, trash, directional signage, shade canopy from established trees

## Recommended Classification (Trailhead or Trail Access Point):

Trailhead





Camp May Rd closed at ski area, ¼ mile from trail



Trailhead as seen from Google Street View as access road was closed at time of site visit. Amenities present – restrooms, seating, trash, directional signage

# 37. South Perimeter Trailhead

On West Jemez Rd

#### **Evaluation of Comfort and Convenience Features**

Component	Count	Condition, Comfort & Convenience (0-3)
Trailhead Signage	0	0
Parking	1	2
Directional Signage	1	2
Shade	0	0
Informational Kiosk	0	0
Trash Receptacles	0	0
Restrooms	0	0
Lights	0	0
Seating	0	0
Water Fountain	0	0
Dog Pick-Up Station	0	0
TOTAL	2	4

# **Evaluation of Trailhead Design and Ambiance**

	Overall Ambiance &
	Design (1-3)
Trailhead/Trail Access Point	1

#### **Neighborhood & Community Score**


Criteria	Neighborhood Score (1-3)	Community Score (1-3)
<b>Location &amp; Trail Access</b>	1	2
Trail Connections	1	2
AVERAGE	1.5	

## **Comments:**

- Ample parking with surrounding mature pine trees makes for a scenic trail access
- Limited street signage, trail signage and any trail access distinguishing features make this access difficult to locate
- Unique opportunity to highlight the 'climbing area' assessed from this trail access

# Recommended Classification (Trailhead or Trail Access Point):

**Trail Access Point** 



# 38. Cañon del Valle Trail Access Point

On West Jemez Rd

#### **Evaluation of Comfort and Convenience Features**

Component	Count	Condition, Comfort & Convenience (0-3)
Trailhead Signage	0	0
Parking	1	2
Directional Signage	0	0
Shade	0	0
Informational Kiosk	0	0
Trash Receptacles	0	0
Restrooms	0	0
Lights	0	0
Seating	0	0
Water Fountain	0	0
Dog Pick-Up Station	0	0
TOTAL	1	2

# **Evaluation of Trailhead Design and Ambiance**

9	
	Overall Ambiance & Design (1-3)
Trailhead/Trail Access Point	1

#### **Neighborhood & Community Score**


Criteria	Neighborhood Score (1-3)	Community Score (1-3)
Location & Trail Access	1	2
Trail Connections	1	2
AVERAGE	1.5	

#### **Comments:**

- Boulder-marked parking and turnaround area; surrounding mature pine trees make for a scenic trail
- Limited street signage, trail signage and any trail access distinguishing features make this access difficult to locate
- Closed gate and lack of defined entry or signage make it unclear if non-motorized access is allowed

## Recommended Classification (Trailhead or Trail Access Point):

**Trail Access Point** 



# 39. Perimeter Trail Access Point

On West Jemez Rd

#### **Evaluation of Comfort and Convenience Features**

Component	Count	Condition, Comfort & Convenience (0-3)
Trailhead Signage	0	0
Parking	0	0
Directional Signage	0	0
Shade	0	0
Informational Kiosk	0	0
Trash Receptacles	0	0
Restrooms	0	0
Lights	0	0
Seating	0	0
Water Fountain	0	0
Dog Pick-Up Station	0	0
TOTAL	0	0

# **Evaluation of Trailhead Design and Ambiance**

9	
	Overall Ambiance & Design (1-3)
Trailhead/Trail Access Point	1

# **Neighborhood & Community Score**


Criteria	Neighborhood Score (1-3)	Community Score (1-3)
Location & Trail Access	1	1
Trail Connections	1	1
AVERAGE	1	

## **Comments:**

- Limited street signage, trail signage and any trail access distinguishing features make this access difficult to locate
- Potential for parking area but need for improved access road uphill from Jemez Rd

# Recommended Classification (Trailhead or Trail Access Point):

**Trail Access Point** 



#### 40. Ponderosa Trailhead

At Ponderosa Campground (Bandelier National Monument)

**Evaluation of Comfort and Convenience Features** 

Component	Count	Condition, Comfort & Convenience (0-3)
Trailhead Signage	1	3
Parking	1	3
Directional Signage	2	3
Shade	1	3
Informational Kiosk	1	3
Trash Receptacles	1	3
Restrooms	1	2
Lights	0	0
Seating	0	0
Water Fountain	1	2
Dog Pick-Up Station	0	0
TOTAL	9	22

## **Evaluation of Trailhead Design and Ambiance**

9	
	Overall Ambiance & Design (1-3)
Trailhead/Trail Access Point	3

## **Neighborhood & Community Score**

Criteria	Neighborhood Score (1-3)	Community Score (1-3)
Location & Trail Access	2	3
Trail Connections	2 3	
AVERAGE	2.5	

## **Comments:**

- Well-establish trailhead with shared amenities of National Monument group campground area including restrooms, parking, access to water
- Dense pine tree canopy provides shade and scenic forest environment
- Dogs not allowed as this is a National Monument trail

# Recommended Classification (Trailhead or Trail Access Point):

Trailhead





Parking area, turnaround and restrooms



Trail signage in parking area



Trailhead with kiosk and directional signage



Kiosk with trail map and interpretive info

### 41. Burnt Mesa Trailhead

In Bandelier National Monument

#### **Evaluation of Comfort and Convenience Features**

Component	Count	Condition, Comfort & Convenience (0-3)
Trailhead Signage	0	0
Parking	1	2
Directional Signage	1	2
Shade	1	2
Informational Kiosk	1	3
Trash Receptacles	0	0
Restrooms	0	0
Lights	0	0
Seating	0	0
Water Fountain	0	0
Dog Pick-Up Station	0	0
TOTAL	4	9

## **Evaluation of Trailhead Design and Ambiance**

9	
	Overall Ambiance & Design (1-3)
Trailhead/Trail Access Point	2

## **Neighborhood & Community Score**

Criteria	Neighborhood Score (1-3)	Community Score (1-3)
Location & Trail Access	2	3
Trail Connections	2 3	
AVERAGE	2.5	

## **Comments:**

- Well-defined gravel parking area, clearly marked trail access point
- Lack of trail signage approaching the parking area on State Road 4
- Dense pine tree canopy provides shade and scenic forest environment at parking area
- Dogs not allowed as this is a National Monument trail

# Recommended Classification (Trailhead or Trail Access Point):

Trailhead





Gravel parking area off State Road 4 (~6-8 cars)



Trailhead with kiosk and directional signage



Kiosk with trail map and interpretive info

# 42. Old Road Trails Access Point

On State Road 4, Gate 2

## **Evaluation of Comfort and Convenience Features**

Component	Count	Condition, Comfort & Convenience (0-3)
Trailhead Signage	0	0
Parking	1	1
Directional Signage	1	2
Shade	0	0
Informational Kiosk	1	3
Trash Receptacles	0	0
Restrooms	0	0
Lights	0	0
Seating	0	0
Water Fountain	0	0
Dog Pick-Up Station	0	0
TOTAL	3	6

# **Evaluation of Trailhead Design and Ambiance**

9	
	Overall Ambiance & Design (1-3)
Trailhead/Trail Access Point	1

## **Neighborhood & Community Score**

Criteria	Neighborhood Score (1-3)	Community Score (1-3)
Location & Trail Access	1	2
Trail Connections	1	2
AVERAGE	1.5	

## **Comments:**

- Limited street and trail signage and ill-defined parking make this trail access point difficult to locate
- Directional signage at parking area would help orient users to access road

# Recommended Classification (Trailhead or Trail Access Point):

**Trail Access Point** 





Pullout parking along State Rd 4; ~ 3-4 cars



~200 ft access road from parking area



Trail access point with access gate and kiosk



Kiosk with updated trail map and trail info

# 43. Knife Edge Trail Access Point

On State Road 4, Gate 3

## **Evaluation of Comfort and Convenience Features**

Component	Count	Condition, Comfort & Convenience (0-3)
Trailhead Signage	0	0
Parking	1	1
Directional Signage	1	2
Shade	0	0
Informational Kiosk	1	3
Trash Receptacles	0	0
Restrooms	0	0
Lights	0	0
Seating	0	0
Water Fountain	0	0
Dog Pick-Up Station	0	0
TOTAL	3	6

## **Evaluation of Trailhead Design and Ambiance**

3	
	Overall Ambiance & Design (1-3)
Trailhead/Trail Access Point	1

## **Neighborhood & Community Score**

Criteria	Neighborhood Score (1-3)	Community Score (1-3)
Location & Trail Access	1	2
Trail Connections	1	2
AVERAGE	1.5	

## **Comments:**

- Minimal access point with updated gate and newer trail map sign
- Limited street and trail signage, ill-defined parking make this trail access point difficult to locate

# Recommended Classification (Trailhead or Trail Access Point):

**Trail Access Point** 





Access gate and kiosk at Gate 3



Trail access beyond, kiosk



Kiosk with updated trail map and trail info

# 44. Powerline Point Trail Access Point

On State Road 4, Gate 4

#### **Evaluation of Comfort and Convenience Features**

Component	Count	Condition, Comfort & Convenience (0-3)
Trailhead Signage	0	0
Parking	1	1
Directional Signage	1	2
Shade	0	0
Informational Kiosk	1	3
Trash Receptacles	0	0
Restrooms	0	0
Lights	0	0
Seating	0	0
Water Fountain	0	0
Dog Pick-Up Station	0	0
TOTAL	3	6

## **Evaluation of Trailhead Design and Ambiance**

3	
	Overall Ambiance & Design (1-3)
Trailhead/Trail Access Point	1

## **Neighborhood & Community Score**

Criteria	Neighborhood Score (1-3)	Community Score (1-3)
Location & Trail Access	1	2
Trail Connections	1	2
AVERAGE	1.5	

## **Comments:**

- Minimal access point with updated gate and newer trail map sign
- Limited street and trail signage, ill-defined parking make this trail access point difficult to locate
- would help orient users to access road

## Recommended Classification (Trailhead or Trail Access Point):

**Trail Access Point** 





Pullout parking along State Road 4; ~ 3-4 cars



Access gate and kiosk at end of access road



Kiosk with updated trail map and trail info

## 45. Ridgeline-Potrillo Mesa Trail Access Point

On State Road 4, Gate 8A

#### **Evaluation of Comfort and Convenience Features**

Component	Count	Condition, Comfort & Convenience (0-3)
Trailhead Signage	0	0
Parking	1	1
Directional Signage	1	2
Shade	1	2
Informational Kiosk	1	3
Trash Receptacles	0	0
Restrooms	0	0
Lights	0	0
Seating	0	0
Water Fountain	0	0
Dog Pick-Up Station	0	0
TOTAL	4	8

# **Evaluation of Trailhead Design and Ambiance**

3	
	Overall Ambiance & Design (1-3)
Trailhead/Trail Access Point	1

#### **Neighborhood & Community Score**

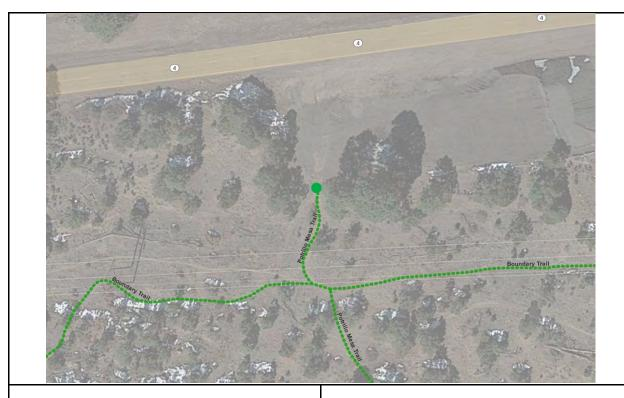
Criteria	Neighborhood Score (1-3)	Community Score (1-3)
Location & Trail Access	1	2
Trail Connections	1	2
AVERAGE	1.5	

## **Comments:**

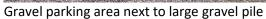
- Minimal access point with updated gate and newer trail map sign
- Limited street and trail signage, ill-defined parking make this trail access point difficult to locate
- Directional signage at parking area would help orient users to access road
- Available space for parking and the existing trail connections makes this trail access a candidate for trailhead improvements

## Recommended Classification (Trailhead or Trail Access Point):

**Trail Access Point** 









Access gate and kiosk



Kiosk with updated trail map and trail info

#### 46. Water Canyon Overlook Trail Access Point

On State Road 4, Gate 10

#### **Evaluation of Comfort and Convenience Features**

Component	Count	Condition, Comfort & Convenience (0-3)
Trailhead Signage	0	0
Parking	0	0
Directional Signage	1	2
Shade	0	0
Informational Kiosk	1	3
Trash Receptacles	0	0
Restrooms	0	0
Lights	0	0
Seating	0	0
Water Fountain	0	0
Dog Pick-Up Station	0	0
TOTAL	2	5

# **Evaluation of Trailhead Design and Ambiance**

	Overall Ambiance &
	Design (1-3)
Trailhead/Trail Access Point	1

### **Neighborhood & Community Score**

Criteria	Neighborhood Score (1-3)	Community Score (1-3)
Location & Trail Access	1	2
Trail Connections	1	2
AVERAGE	1.5	

## **Comments:**

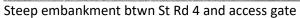
- Minimal access point with updated gate and newer trail map sign
- Limited street and trail signage, ill-defined parking make this trail access point difficult to locate
- Directional signage at parking area would help orient users to access road
- Steep drop-off between road and trail access makes parking difficult; terrain is primitive and presents accessibility issues

# Recommended Classification (Trailhead or Trail Access Point):

**Trail Access Point** 









Access gate and kiosk, steep rugged walkup trail



Trail access with *US Government Property* signs



Kiosk with updated trail map and trail info

## 47. Potrillo Canyon Loop Access Point

On State Road 4, Gate 11

#### **Evaluation of Comfort and Convenience Features**

Component	Count	Condition, Comfort & Convenience (0-3)
Trailhead Signage	0	0
Parking	1	2
Directional Signage	1	2
Shade	0	0
Informational Kiosk	1	3
Trash Receptacles	0	0
Restrooms	0	0
Lights	0	0
Seating	0	0
Water Fountain	0	0
Dog Pick-Up Station	0	0
TOTAL		7

## **Evaluation of Trailhead Design and Ambiance**

9	
	Overall Ambiance & Design (1-3)
Trailhead/Trail Access Point	2

## **Neighborhood & Community Score**

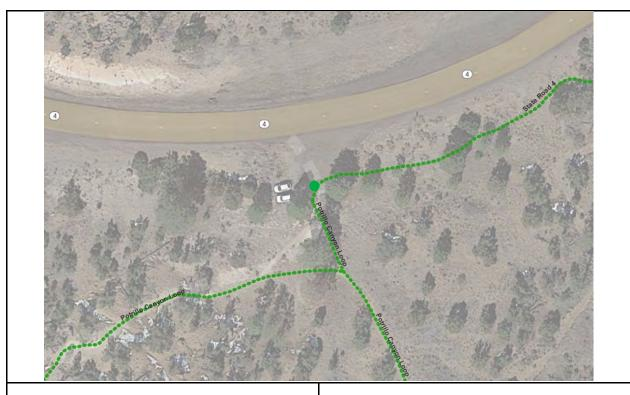
Criteria	Neighborhood Score (1-3)	Community Score (1-3)
Location & Trail Access	1	2
Trail Connections	1	2
AVERAGE	1.5	1

## **Comments:**

- Minimal access point with updated gate and newer trail map sign
- Limited street and trail signage make this trail access point difficult to locate
- Large parking area provides safe pullout from State Road 4; opportunity for trailhead improvements

## Recommended Classification (Trailhead or Trail Access Point):

**Trail Access Point** 





Spacious gravel parking pullout off State Rd 4



Access gate and kiosk



Kiosk with updated trail map and trail info

# 48. White Rock Canyon Rim Trail Access Point

#### On Sherwood Blvd

#### **Evaluation of Comfort and Convenience Features**

Component	Count	Condition, Comfort & Convenience (0-3)
Trailhead Signage	0	0
Parking	1	2
Directional Signage	1	2
Shade	0	0
Informational Kiosk	0	0
Trash Receptacles	0	0
Restrooms	0	0
Lights	0	0
Seating	0	0
Water Fountain	0	0
Dog Pick-Up Station	1	2
TOTAL	3	6

# **Evaluation of Trailhead Design and Ambiance**

3	Overall Ambiance & Design (1-3)	
Trailhead/Trail Access Point	2	

# **Neighborhood & Community Score**

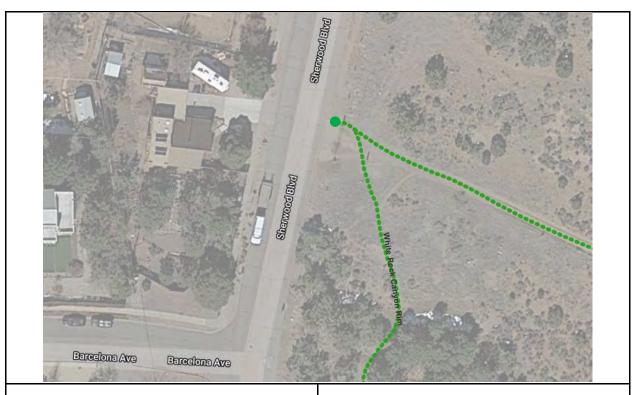
Criteria	Neighborhood Score	Community Score
	(1-3)	(1-3)
<b>Location &amp; Trail Access</b>	1	2
Trail Connections	1	2
AVERAGE	1.5	

## **Comments:**

- Roadside trail access point with dog waste and minimal signage
- Street-side signage could make trail access easier to locate along Sherwood

# Recommended Classification (Trailhead or Trail Access Point):

**Trail Access Point** 





On-street parking along Sherwood Blvd



Dog waste, directional sign, trail sign beyond





#### 49. Red Dot Trailhead

## On Piedra Loop

#### **Evaluation of Comfort and Convenience Features**

Component	Count	Condition, Comfort & Convenience (0-3)
Trailhead Signage	0	0
Parking	1	2
Directional Signage	1	2
Shade	0	0
Informational Kiosk	1	3
Trash Receptacles	0	0
Restrooms	0	0
Lights	0	0
Seating	0	0
Water Fountain	0	0
Dog Pick-Up Station	0	0
TOTAL	3	7

# **Evaluation of Trailhead Design and Ambiance**

	Overall Ambiance &
Trailhead/Trail Access Point	Design (1-3) 3

## **Neighborhood & Community Score**


Criteria	Neighborhood Score (0-3)	Community Score (0-3)
Location & Trail Access	2	3
Trail Connections	2	3
AVERAGE	2.5	

## **Comments:**

- Trailhead with scenic views, an updated kiosk and pull-out area for on-street parking
- Scenic location, existing improvements, and available on-street parking make this a high-priority candidate for trailhead improvements, including accessibility improvements (existing stairs), signage, pet station, seating

## Recommended Classification (Trailhead or Trail Access Point):

Trailhead



## 50. Pinon Park Trail Access Point

At Sherwood Blvd and State Road 4

#### **Evaluation of Comfort and Convenience Features**

Component	Count	Condition, Comfort & Convenience (0-3)
Trailhead Signage	0	0
Parking	1	2
Directional Signage	0	0
Shade	0	0
Informational Kiosk	0	0
Trash Receptacles	0	0
Restrooms	0	0
Lights	0	0
Seating	0	0
Water Fountain	0	0
Dog Pick-Up Station	0	0
TOTAL	1	2

## **Evaluation of Trailhead Design and Ambiance**

	Overall Ambiance &
	Design (1-3)
Trailhead/Trail Access Point	1

#### **Neighborhood & Community Score**

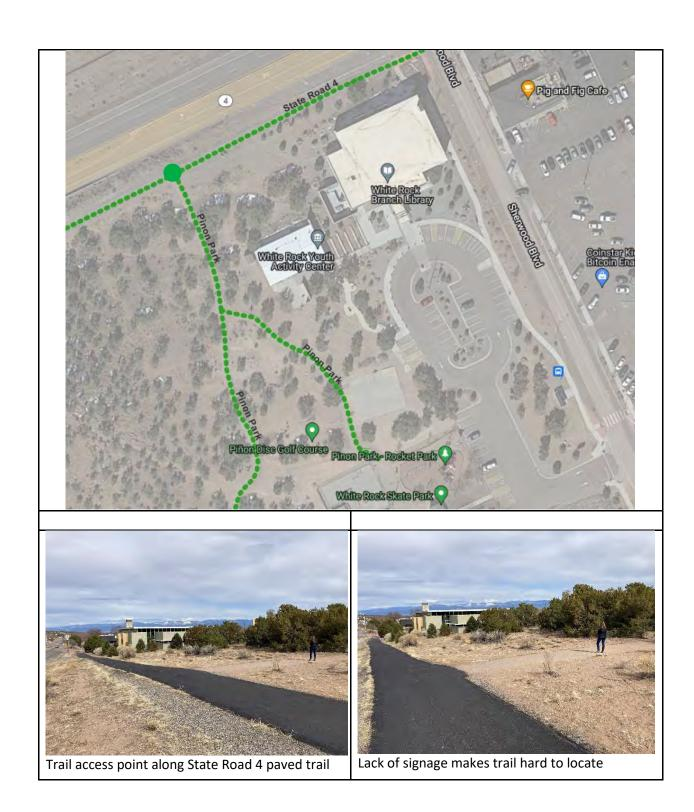
Criteria	Neighborhood Score (1-3)	Community Score (1-3)
Location & Trail Access	1	1
Trail Connections	1	1
AVERAGE	1	

## **Comments:**

- Trail connection between the paved multi-use path along State Road 4 with interior trails near public library
- Currently, there are no signs or identifiers to signal that a trail access exists; unclear where the connections go
- Shared parking at the public library and easy access to Pinon Park make this a candidate for trail access point improvements

## Recommended Classification (Trailhead or Trail Access Point):

**Trail Access Point** 



# 51. Cañada del Buey Trailhead #1

# On State Road 4

#### **Evaluation of Comfort and Convenience Features**

Component	Count	Condition, Comfort & Convenience (0-3)
Trailhead Signage	1	2
Parking	1	2
Directional Signage	0	0
Shade	1	3
Informational Kiosk	0	0
Trash Receptacles	1	2
Restrooms	0	0
Lights	0	0
Seating	1	2
Water Fountain	0	0
Dog Pick-Up Station	0	0
TOTAL	5	11

## **Evaluation of Trailhead Design and Ambiance**

3	Overall Ambiance & Design (1-3)
Trailhead/Trail Access Point	2

# Neighborhood & Community Score

Criteria	Neighborhood Score (1-3)	Community Score (1-3)
Location & Trail Access	2	2
Trail Connections	2	2
AVERAGE	2	

## **Comments:**

- Trailhead along State Road 4 with shaded seating, signage, and a large shade structure
- Ample parking in what is potentially a commercial lot with open connection to trailhead area
- Lack of directional signage, map make it unclear where the trail connection leads

# Recommended Classification (Trailhead or Trail Access Point):

Trailhead





N Mesa Park Rd and parking area



Empty kiosk and directional sign at trailhead



Restroom and interpretive sign at trail start

## 52. State Road 4 Trail Access Point

At the White Rock on Rover Blvd and State Road 4

**Evaluation of Comfort and Convenience Features** 

Component	Count	Condition, Comfort & Convenience (0-3)
Trailhead Signage	0	0
Parking	0	0
Directional Signage	0	0
Shade	0	0
Informational Kiosk	0	0
Trash Receptacles	0	0
Restrooms	0	0
Lights	0	0
Seating	0	0
Water Fountain	0	0
Dog Pick-Up Station	0	0
TOTAL	0	0

# **Evaluation of Trailhead Design and Ambiance**

0	
	Overall Ambiance &
	Design (1-3)
Trailhead/Trail Access Point	1

#### **Neighborhood & Community Score**

Criteria	Neighborhood Score (1-3)	Community Score (1-3)
Location & Trail Access	1	1
Trail Connections	1	1
AVERAGE	1	

#### **Comments:**

- Other than iconic 'white rock', no signage or other markers exist to identify this area as a trail access point
- Opportunity for improvements including signs and trail map since this is a high-traffic intersection that connects to the paved multiuse path along State Road 4

## Recommended Classification (Trailhead or Trail Access Point):

**Trail Access Point** 

107





Colored concrete sidewalk and 'White Rock' at the intersection of Rover Blvd and State Rd 4



Trail connection continues across Rover Blvd

## 53. Mountain Meadows-Chamisa Trail Access Point

**Total Score: 1.1** 

#### At Mountain Meadow Park

**Evaluation of Comfort and Convenience Features** 

Component	Count	Condition, Comfort & Convenience (0-3)
Trailhead Signage	0	0
Parking	0	0
Directional Signage	0	0
Shade	0	0
Informational Kiosk	0	0
Trash Receptacles	0	0
Restrooms	0	0
Lights	0	0
Seating	0	0
Water Fountain	0	0
Dog Pick-Up Station	0	0
TOTAL	0	0

## **Evaluation of Trailhead Design and Ambiance**

	Overall Ambiance & Design (1-3)
Trailhead/Trail Access Point	1

## **Neighborhood & Community Score**

Criteria	Neighborhood Score (1-3)	Community Score (1-3)
Location & Trail Access	1	1
Trail Connections	1	1
AVERAGE	1	

#### **Comments:**

- Connector sidewalk between street and playground that continues past playground to Mountain Meadows-Chamisa trail
- No signage or improvements to identify site as trail access point

## Recommended Classification (Trailhead or Trail Access Point):

**Trail Access Point** 



# 54. Cañada del Buey Trail Access Point #2

On Meadow Lane

#### **Evaluation of Comfort and Convenience Features**

Component	Count	Condition, Comfort & Convenience (0-3)
Trailhead Signage	1	2
Parking	0	0
Directional Signage	1	2
Shade	1	2
Informational Kiosk	0	0
Trash Receptacles	0	0
Restrooms	0	0
Lights	0	0
Seating	0	0
Water Fountain	0	0
Dog Pick-Up Station	1	2
TOTAL	4	8

# **Evaluation of Trailhead Design and Ambiance**

9	
	Overall Ambiance & Design (1-3)
Trailhead/Trail Access Point	1

#### **Neighborhood & Community Score**

Criteria	Neighborhood Score (1-3)	Community Score (1-3)
Location & Trail Access	2	2
Trail Connections	2	2
AVERAGE	2	

## **Comments:**

- Small trail access point with signage, pet waste and improved trail start
- A scenic trail access with convenient connection from residential area to State Road 4 commercial corridor
- Potential for shared parking use at adjacent White Rock United Methodist Church

# Recommended Classification (Trailhead or Trail Access Point):

**Trail Access Point** 



Improved gravel trail, pet station

### 55. Blue Dot Trailhead

#### At Overlook Park

#### **Evaluation of Comfort and Convenience Features**

Component	Count	Condition, Comfort & Convenience (0-3)
Trailhead Signage	2	1
Parking	1	2
Directional Signage	1	1
Shade	0	0
Informational Kiosk	1	1
Trash Receptacles	0	0
Restrooms	0	0
Lights	0	0
Seating	0	0
Water Fountain	0	0
Dog Pick-Up Station	0	0
TOTAL	0	5

# **Evaluation of Trailhead Design and Ambiance**

9		
	Overall Ambiance & Design (1-3)	
Trailhead/Trail Access Point	2	

#### **Neighborhood & Community Score**

Criteria	Neighborhood Score (1-3)	Community Score (1-3)
Location & Trail Access	2	3
Trail Connections	2	3
AVERAGE	2.5	

## **Comments:**

- Shared amenities with park including parking make this a group-friendly trailhead
- Scenic views from trailhead and nearby trail connections
- With multiple trail connections, existing park amenities, a high-priority candidate for trailhead amenity improvements, including signage, seating, waste, pet station

# Recommended Classification (Trailhead or Trail Access Point):

Trailhead

